



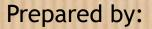
Historic Streetcar Systems of Colorado























Purpose/ Project Objectives

- Streamline Section 106 review process
- Establish a better understanding of streetcar systems in the state
- Develop historic context for streetcar systems in communities across Colorado
- Identify locations of historic streetcar systems and present in GIS-based mapping system
- Establish NRHP evaluation framework









Study Scope

Known Communities with Streetcar Systems

- Aspen
- Boulder
- Colorado Springs
- Cripple Creek/ Victor
- Denver
- Durango
- Englewood
- Fort Collins
- Grand Junction
- Greeley
- Leadville
- Littleton
- Manitou Springs
- Pueblo
- Trinidad
- Interurban Lines











Research Design and Methodology

Research Focused on Key Research Questions:

- Research Focused on 5 Key research questions
 - Establishment
 - Operations
 - Technology
 - Changes
 - Termination

- Literature Search
 - Primary and Secondary Sources
 - Local and State Archives
- Development of GIS Database/ Fields
 - Completed concurrently with Research/ Helped Inform Research



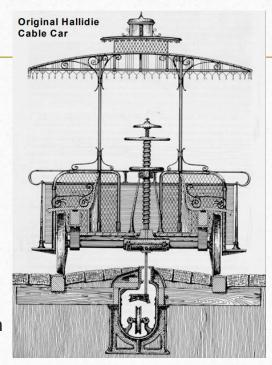







National Streetcar Context

- Horsecars
- Omnibuses
- Steam Dummies
- Cable Car
- Electric
- Became part of everyday Life
 - Several attempts
 - Sprague Overhead Electric- Richmond, VA in 1887-1888
- Decline of Streetcars: Popularity/ availability of automobiles, electric trolley buses, buses. Most streetcars gone by 1950s.













Streetcars in Colorado

- Horsecars (1871- ca. 1900)
- Cable Cars, Denver Only (1888-1900)
- Electric Technology:
 - Denver- 1889 (2 years after Richmond)
 - WWII gave new life- Denver ending in 1950 and Fort Collins ending in 1952
- Motives:
 - Public Transport, Civic Pride, Real Estate Development, Recreation/ Tourism, Industrial/ Commercial, Education


- Ownership often by local well-respected residents
- Specific routes occasionally funded by residents
- No municipal-started lines
- Rarely municipally run
- Most started as for-profit endeavors


















Uniquely Colorado

- Weather
- Silver Panic of 1893
- Minority ownership/ operation of streetcars













Interurbans/ The End of Colorado's Streetcars

INTERURBANS

- In CO, built between 1901-1908
- Connected Denver with Golden, Arvada, Lakewood and Boulder
- Connected Grand Junction with Fruita
- Connected Cripple Creek District
- Many plans for larger network connecting the Front Range, but never came to Fruition

THE END

- Automobile High Country Tourism
- Highways improved
- Great Depression
- World War II- Many again depended on streetcars
- Post-War- Automobile use increased, cheaper and more flexible to use trolley coach or bus









Aspen

 Aspen City Railway: (1889-1893) Horsecar
























Boulder

- Boulder Railway and Improvement Company (1891-1892) Horsecar
- Boulder Railway and Utility Company (1899-1902) Electric
- Boulder Electric Light Company (1902-1906) Electric
- Northern Colorado Power Company (1906-1914) Electric
- Western Light and Power Company (1914-1922) Electric
- Public Service Company of Colorado (1922-1931) Electric



















Colorado Springs

- Colorado Springs & Manitou Street Railway Company (1887-1890) Horsecar
- Colorado Springs Rapid Transit Company (1890-1902) Electric
- Manitou Electric Railway and Casino Company (1893-1895) Electric
- Colorado Springs & Interurban Railway Company (1902-1932) Electric



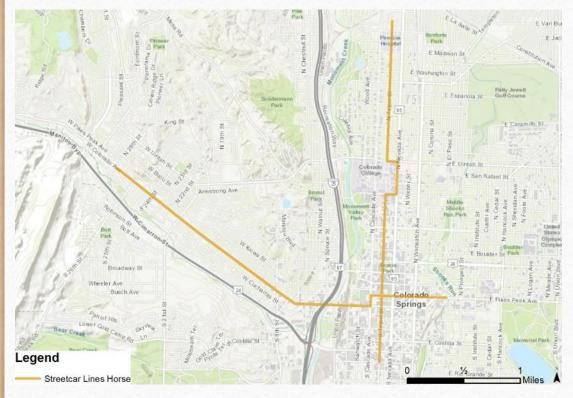


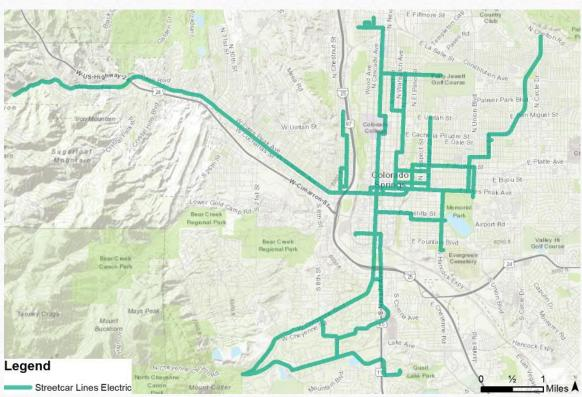




Colorado Springs

Horsecar





Electric

















Cripple Creek

- Cripple Creek District Railway (1897-1899) Electric
- Colorado Springs & Cripple Creek District Railway (1899-1923) Electric

















Denver

- 1st horsecar in 1871
- Major competition between companies
- Horsecar, Steam Dummy, Gravity Horsecar, Cable Car, Electric
- As technology evolved, old routes often converted to electric, some abandoned
- Eventually The Denver Tramway controlled all streetcar operations in Denver

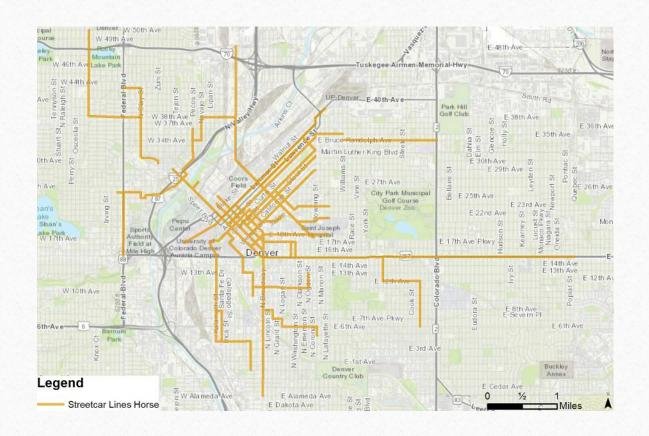


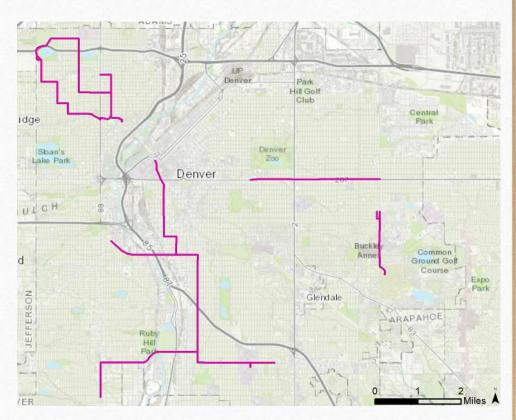






Denver





Horsecar Lines in Denver

Steam Dummy Lines in Denver

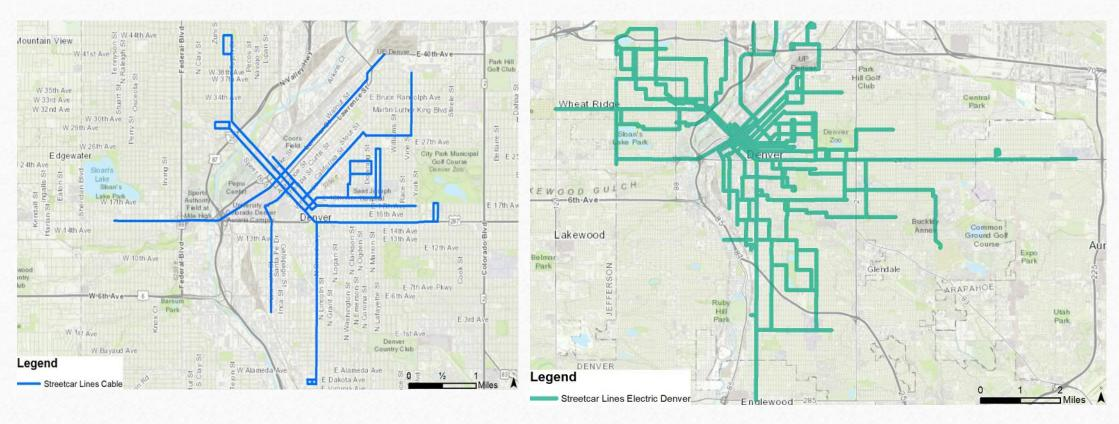








Denver



Cable Car Lines in Denver

Electric Car Lines in Denver



















- Denver, Lakewood & Golden/ Denver and Inter-Mountain Railroad (1890-1953)
 - Denver to Golden via Lakewood
- Denver & Northwestern Railway (1901-1950)
 - Denver to Golden via Leyden and Arvada
- Denver & Interurban Railroad (1904-1926)
 - Denver to Boulder







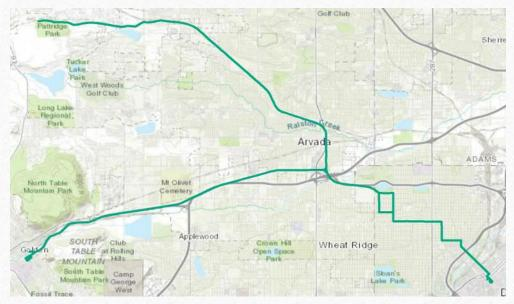


Denver Interurbans

Map of the Denver, Lakewood & Golden Line



Map of Denver & Northwestern Line



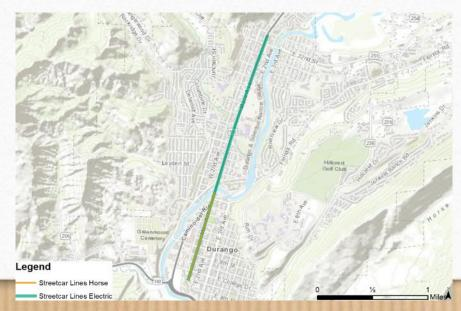







Durango

- Durango City & Suburban Railway
 Co. (1891-1892) Horsecar
- Durango Railway & Realty Company (1893-1920) Electric











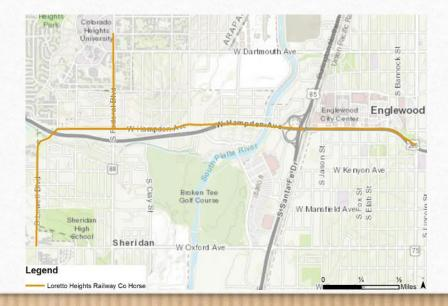




Englewood

- Cherrelyn Gravity & Bronco Railroad (ca. 1892-1910) Horsecar
- Loretto Heights Railway
 Company/ Fort Logan Street
 Railway (1898-1901) Horsecar

















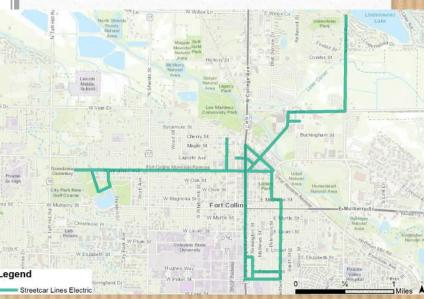






Fort Collins

- Denver & Interurban Railroad Company (1906-1918) Electric
- Fort Collins Municipal Railway (1918-1952) Electric



















Grand Junction

- Grand Junction Street Car Company (1890-1891) Horsecar
- Grand Junction Street Railway Co. (1891-c.1901) Horsecar
- City of Grand Junction (1901-1903) Horsecar
- Grand Junction & Grand River Valley Railway Company (1909-1914) Electric

Grand River Valley Railway Company (1914-1926) Electric

Grand River Valley Railroad (1926-1935) Electric



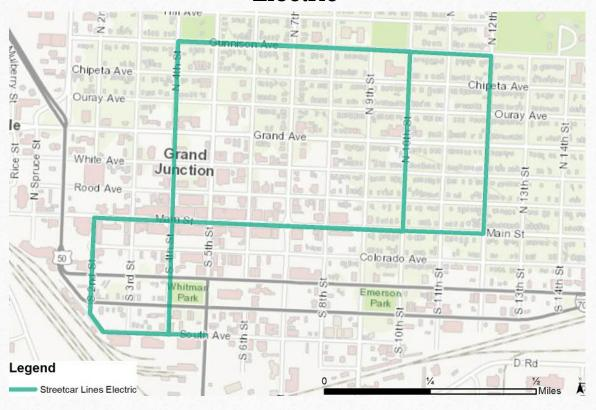




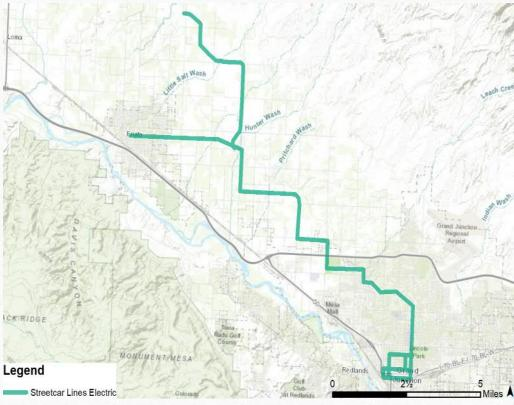


Grand Junction

Electric



Interurban- Grand Junction to Fruita





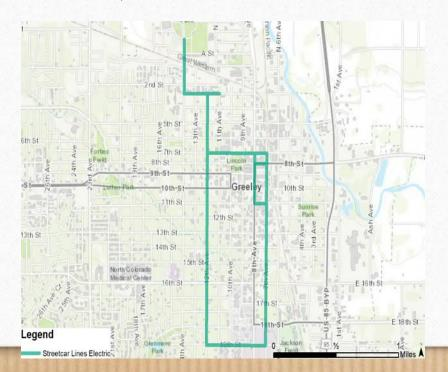






Greeley

 Greeley & Denver Railroad (1910-1922) Electric







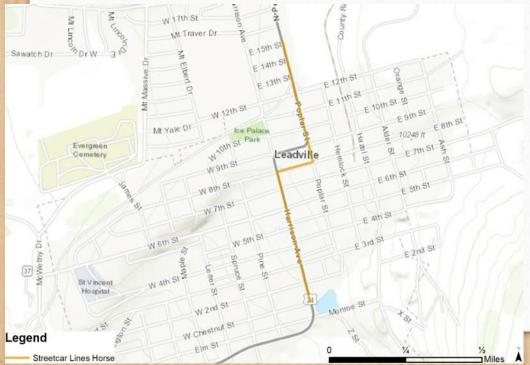






Leadville

* Leadville Street Railroad Company (1881-1882) Horsecar















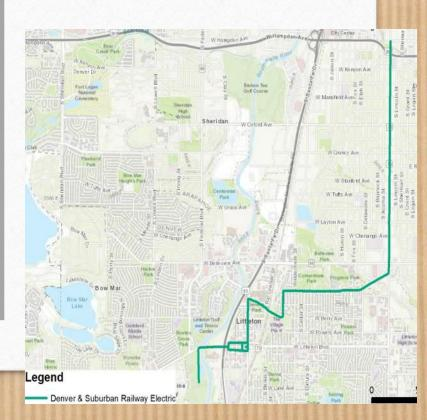




Images from the Collection of the Littleton Museum.

Littleton

* Denver & South Platte Railway (1907-1926) Electric



















Pueblo

- Pueblo Street Railroad (1878-1889) Horsecar
- Pueblo City Railway Company (1889-1895) Electric
- Pueblo Electric Street Railway (1895-1899) Electric
- Pueblo Suburban Traction & Lighting Company (1899-1911)
 Electric
- Arkansas Valley Railway, Light & Power Company (1911-1921) Electric
- Southern Colorado Power
 Company (1921-1947) Electric







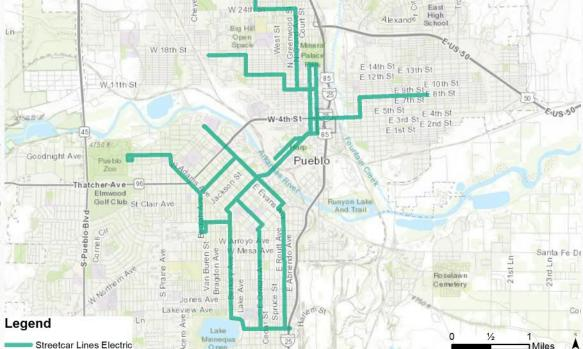


Pueblo



Horse Car





Electric









Trinidad

- Trinidad Street Railway (1882c. 1892) Horse
- Trinidad Electric Railway Company (1903-1923) Electric







Registration Requirements/ Integrity

- Determining Boundaries
- Determining Significance
- Level of Significance
- Period of Significance
- Retention of Character-Defining Features
- Assessing Integrity
 - Location
 - Setting
 - Design
 - Materials
 - Workmanship
 - Feeling
 - Association











Have a project that might impact a streetcar line? Want to learn more about streetcar systems in your community? Follow this checklist to guide your research!

Streetcar Research Checklist

Background Information
Consult Streetcar GIS tool, the Colorado Historic Streetcar Viewer, to identify company,
mode of transport, years of operation, extent of line
Consult OAHP COMPASS database
Review current aerial maps
Review historic context from this report, Historic Streetcar Systems of Colorado
Detailed Historical Research
Consult the Bibliography of this report
Complete Historic Map Research
Streetcar Company and/or Railroad Maps
L ocal Maps
Sanborn Fire Insurance Company Maps
USGS Maps
Maps in secondary sources
Consult Historic Aerial Photography
Visit Local Archives/ Libraries
Secondary Sources
Streetcar Company Collections
Newspaper Clippings
Oral Histories
Contact Local Government Offices (Public Works, Preservation)
Consult Period Journals (Street Railway Journal, Electric Railway Journal)









Future Research and Contexts

- Underrepresented and minority group ownership and participation in streetcar systems
- Contexts related to streetcar suburbs and streetcar commercial districts
- Rolling stock
- Updating of Colorado Historic Streetcar Viewer







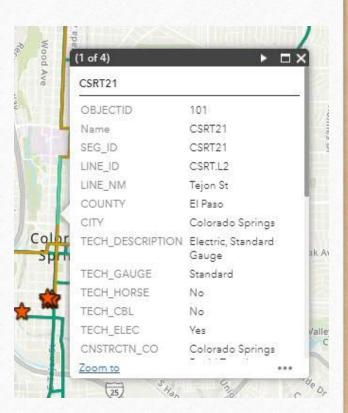




ESRI ARCGIS Geodatabase

- Locations not field verified
- Road centerlines used for approximate locations
- Streetcar routes documented as line
- Associated resources found during research identified on maps

- Attributes
 - Technology
 - Gauge
 - Construction Company
 - Construction Date
 - Operating Companies
 - Operations Start
 - Operations End
 - Property Type
 - Historic Significance
 - Existing Condition
 - Data Source
 - COMPASS Number



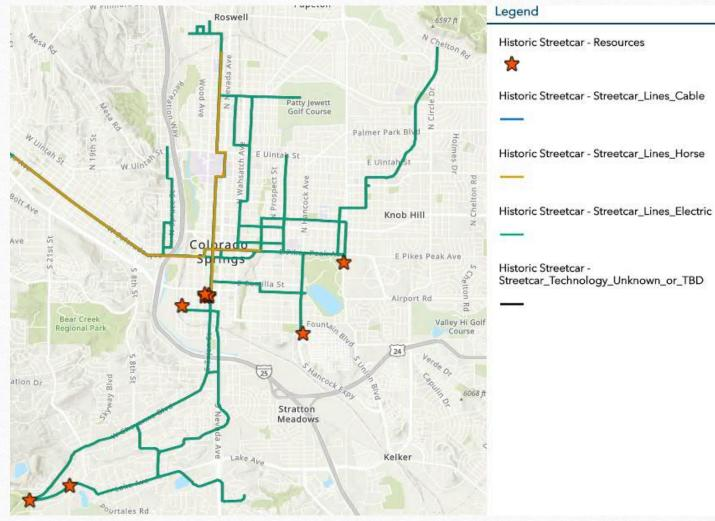








Mapping by Streetcar Technology



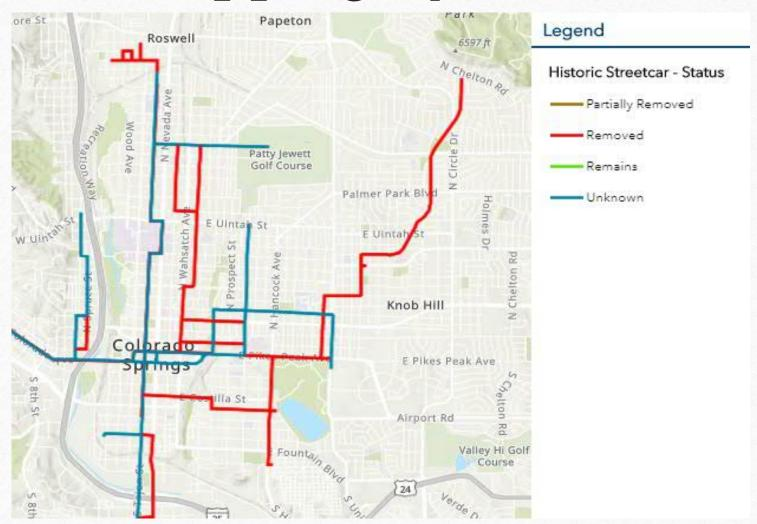








Mapping by Status











Mapping by Year of Operation

Legend

Historic Streetcars Time Lapse_WFL1 -Resources



Historic Streetcars Time Lapse_WFL1 -Streetcar_Lines_Cable

Historic Streetcars Time Lapse_WFL1 -Streetcar_Lines_Horse

Historic Streetcars Time Lapse_WFL1 -Streetcar_Lines_Electric

Historic Streetcars Time Lapse_WFL1 -Streetcar_Technology_Unknown_or_TBD

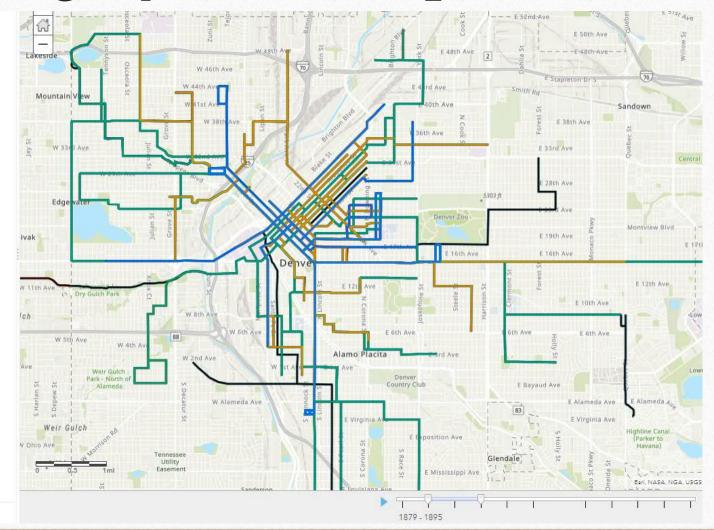
Historic Streetcars Time Lapse_WFL1 -Status

--- Partially Removed

Removed
Remains

- Unknown

Trust Center Contact Earl Report Abuse











Questions and Discussion

Historic Streetcar Systems of Colorado

Contact Info:

Barbara Stocklin-Steely, <u>Barbara.Stocklin@state.co.us</u>
Nick VanderKwaak, <u>Nick.Vanderkwaak@aecom.com</u>
Jen Wahlers, <u>Jennifer@archprofessionals.com</u>
Ethan Raath, <u>Ethan.Raath@meadhunt.com</u>

GIS Application Link: https://arcg.is/1Da94i

Report Link: https://www.codot.gov/programs/research/pdfs/2020-research-reports/cdot-2020-11.pdf



